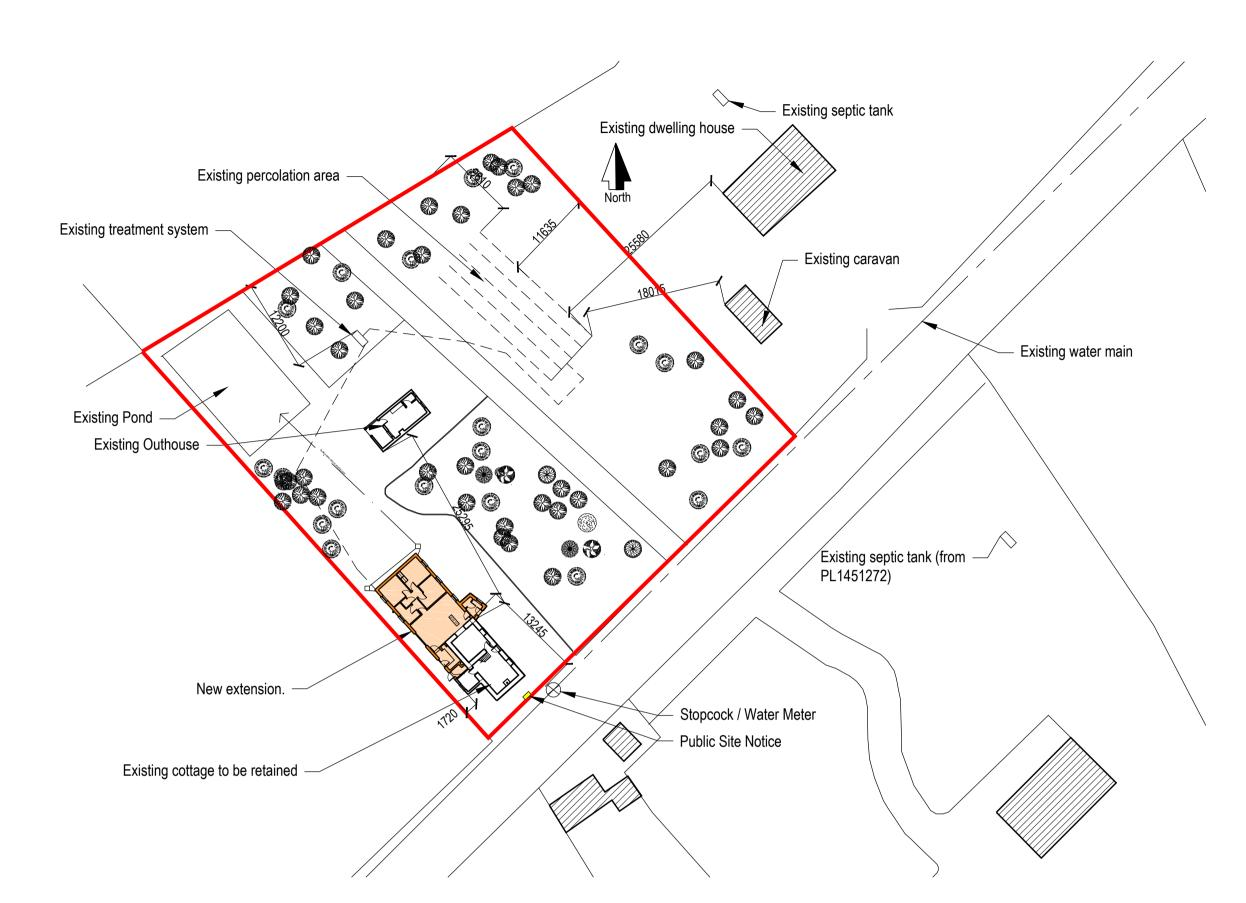
- 1. Where this drawing is marked PLANNING PERMISSION below, this drawing been prepared soley for use as part of an application for full planning permission. It is not intended for construction or contractual purposes. It is to be read in conjunction with the other drawings and documents which constitute the statutory application.
- 2. Where this drawing is marked FOR TENDER or CONTRACT it is to be read in conjunction with the other drawings and documents which constitute the complete set of tender or contract documents.
- 3. Where this drawing is marked FOR CONSTRUCTION below, this drawing is to be cross-checked on site and with the set of any other drawings and documents of which it forms part, prior to any construction taking place on site. Figured dimensions only to be taken from this drawing. The Architects are to be informed immediately of any discrepancy which is identified.

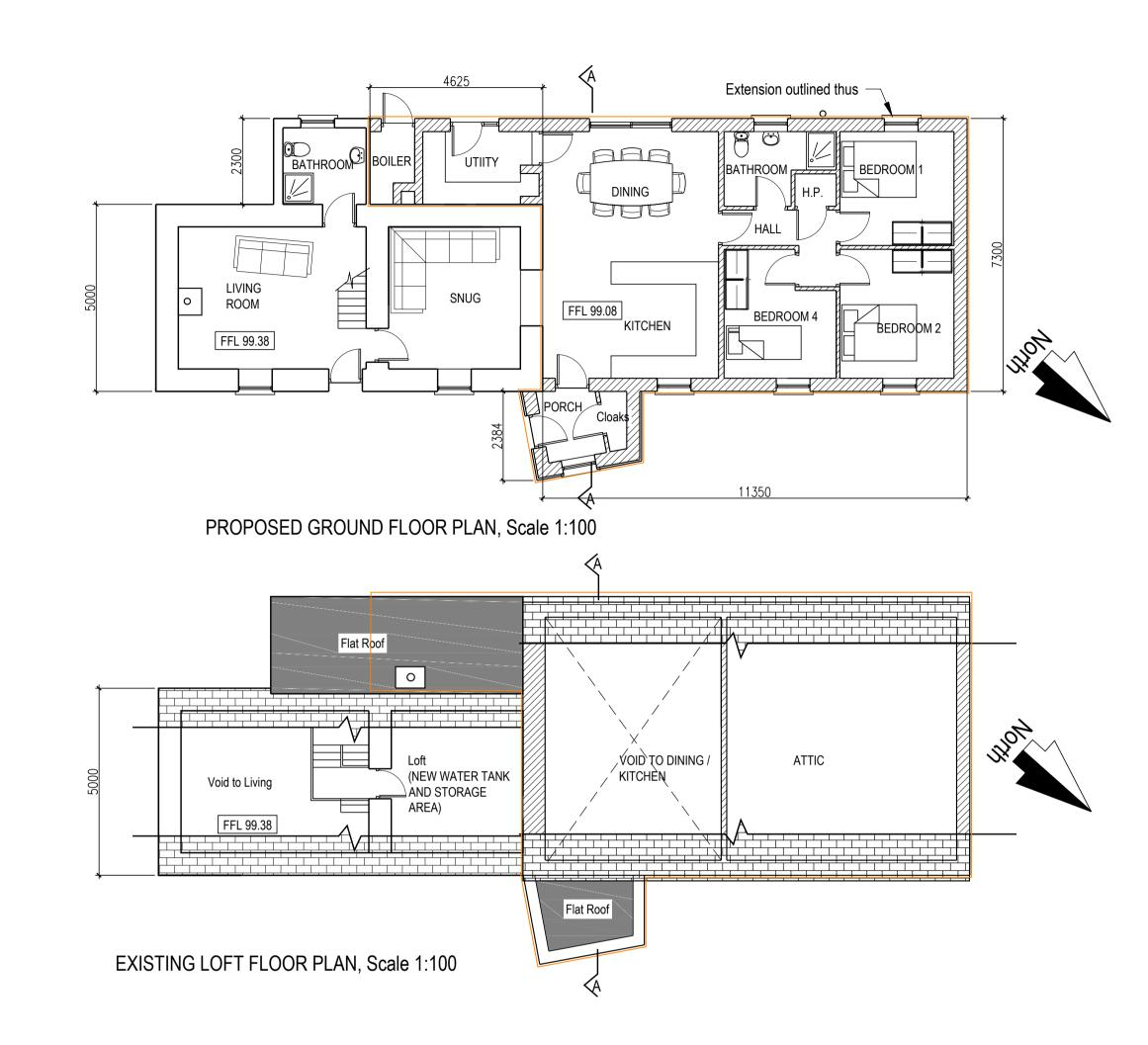


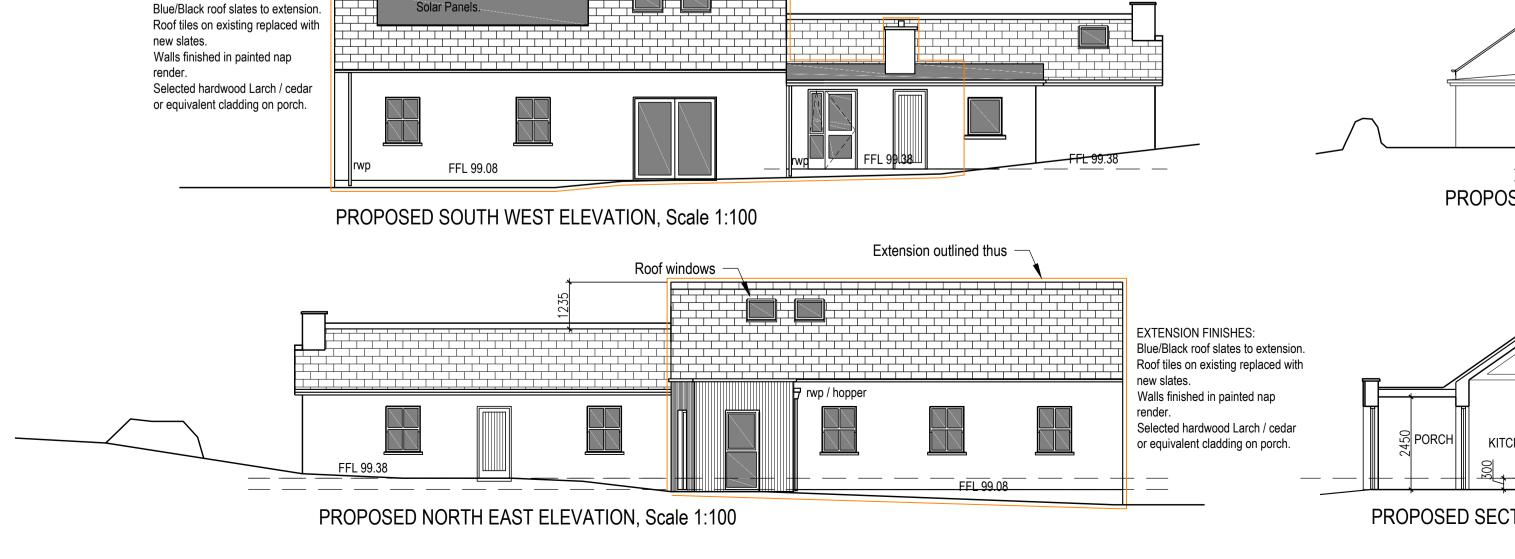
PROPOSED SITE LAYOUT PLAN, Scale 1:500

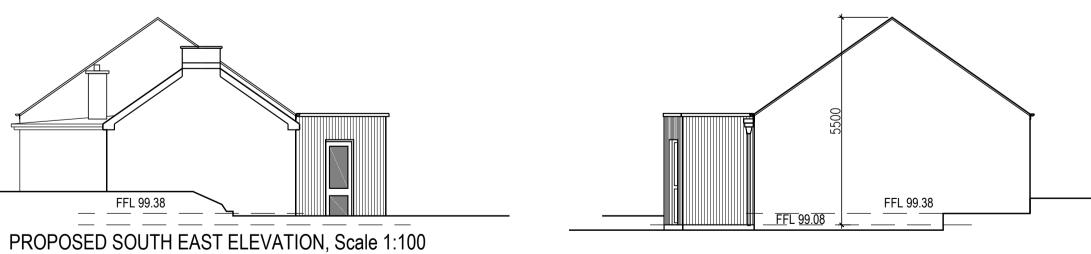
Roof windows

Extension outlined thus

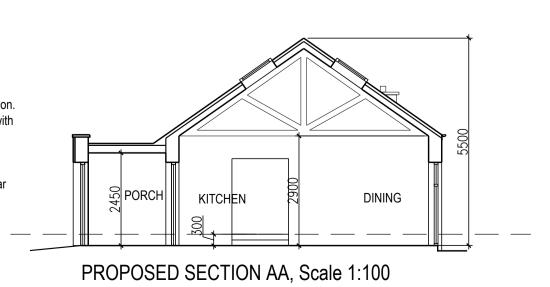
EXTENSION FINISHES:







PROPOSED NORTH WEST ELEVATION, Scale 1:100





Drawing S	Status PLANNING APPLI	CATION		Drawn By BC
Client	FRANCK PASQUIER			Checked By
Project	HOUSE REFURBISHMENT & EXTENSION, TULLYVOOSE, CO. DONEGAL.			Scale 1:100
Title	GENERAL ARRANGEMENT DRAWINGS PLANS, SECTIONS, ELEVATIONS			Date AUG 2016
Job No.	16S20	Stage 3	Drawing No. 003	Rev A

© COPYRIGHT. This drawing or design may not be reproduced without permission.